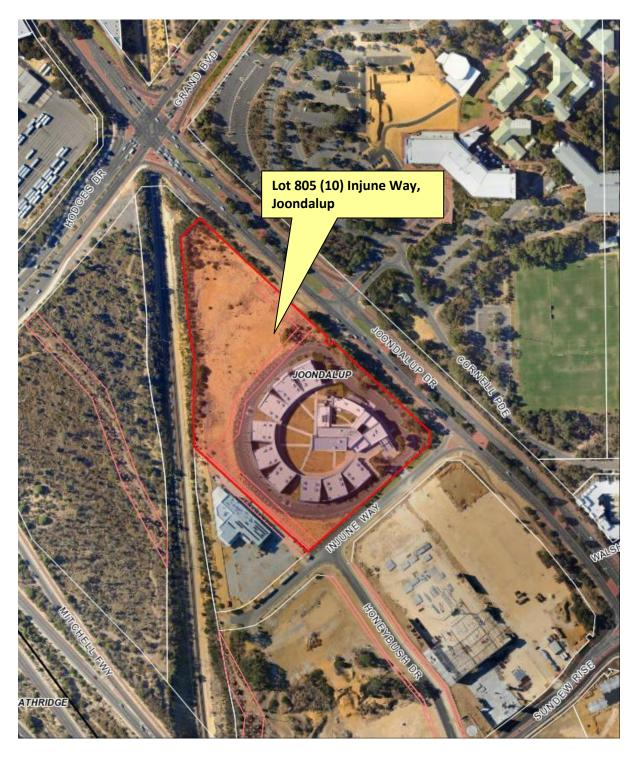
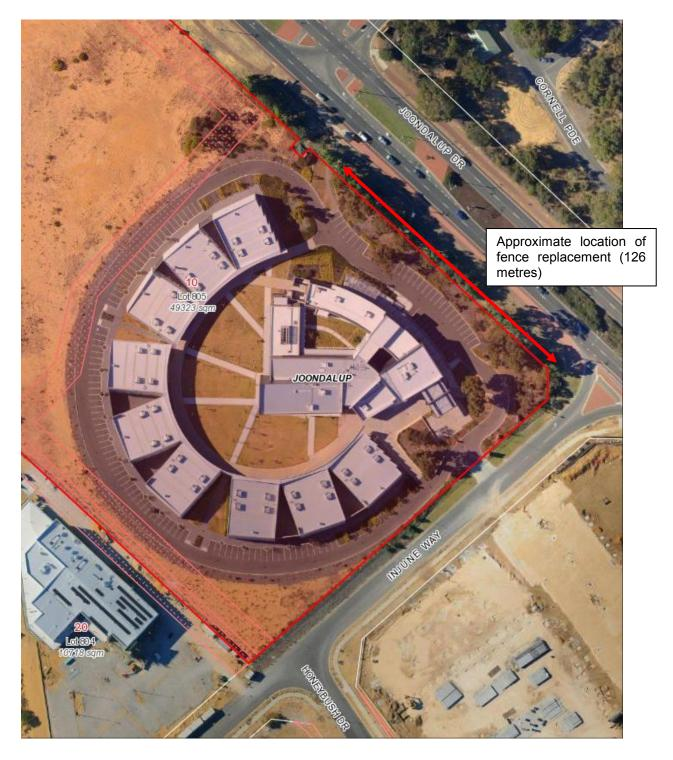
Location plan

APPENDIX 2 ATTACHMENT 1 Page 1 of 2






ATTACHMENT 2

Site photos

Page 1 of 2

Existing fencing to the southern boundary (Injune Way) and truncation – previously approved





Site photos



Existing chain mesh fencing to Joondalup Drive frontage – to be removed, and replaced (in part) as per the recommendations in this report.

Page 1 of 2

